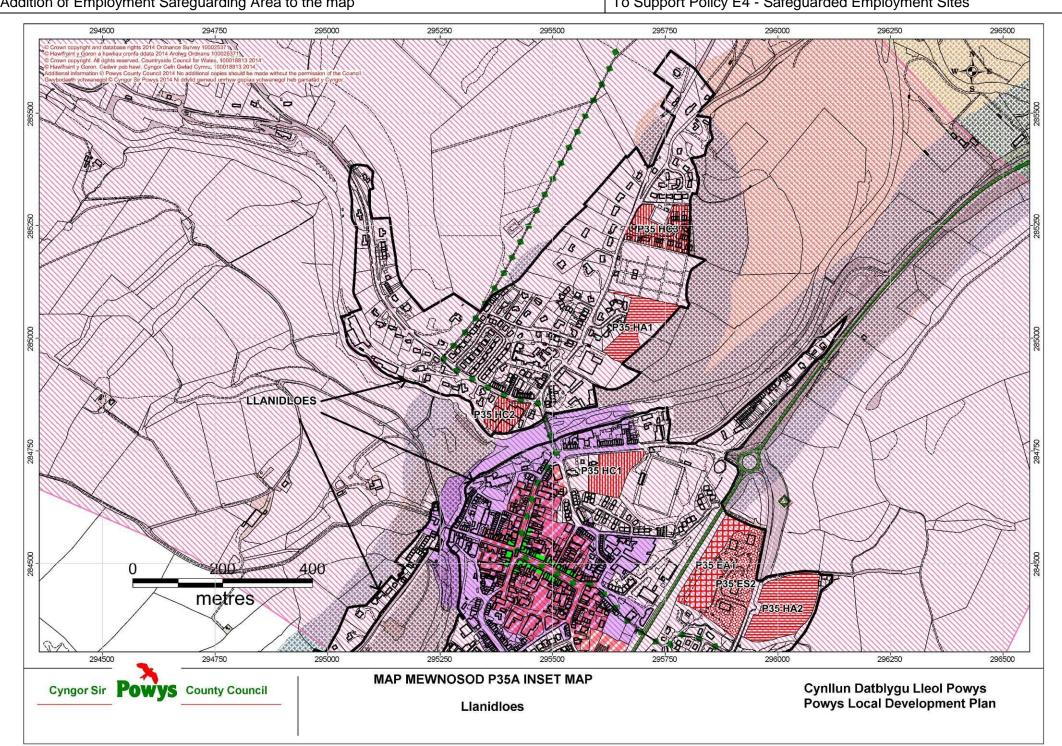

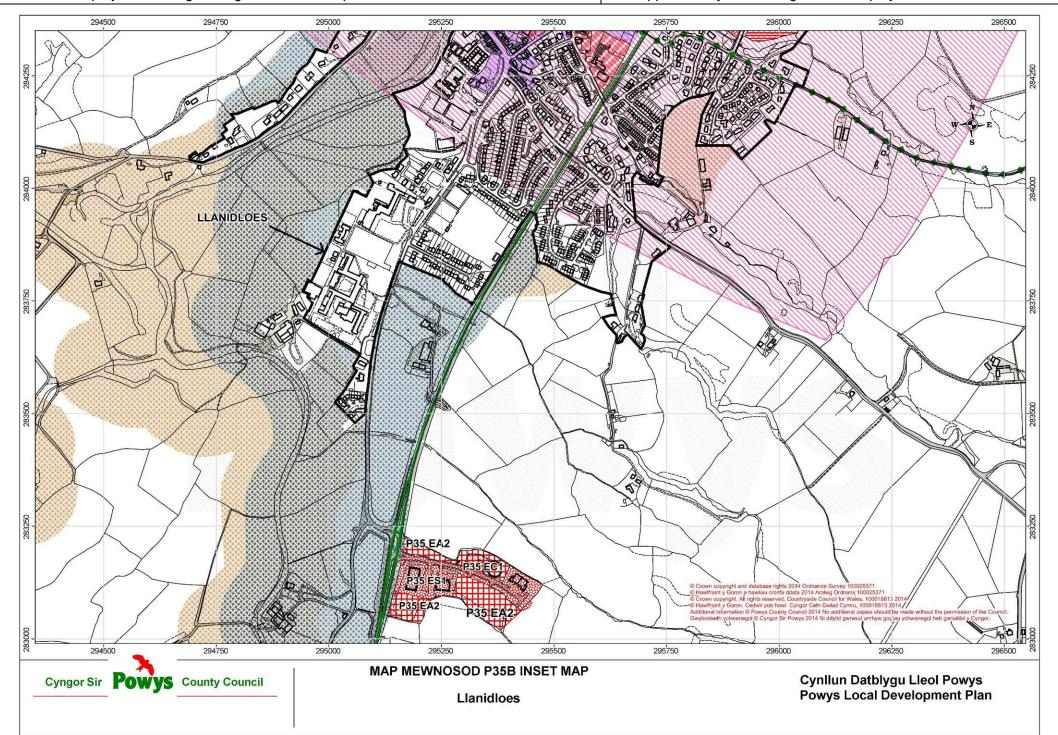
| Matters Arising Change (MAC) Ref: MAC M36 | Map Number / Name: | P35A / Llanidloes |
|---|--|-------------------|
| Matters Arising Change: | Reason: | |
| Addition of Primary Shopping Frontage | Correction of an omission To Support Policy E4 - Safeguarded Employment Sites | |






© Crown copyright and database rights 2017 Ordnance Survey 100025371.

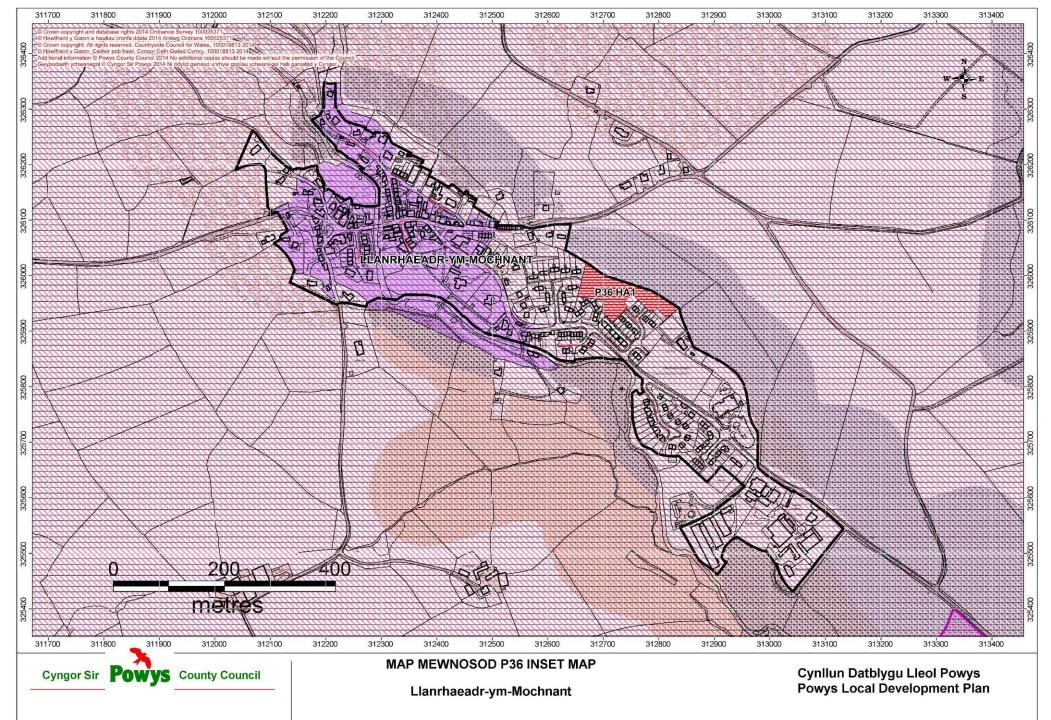
| | Matters Arising Change (MAC) Ref: MAC M37 | Map Number / Name: | P35B / Llanidloes |
|--|---|---|-------------------|
| | Matters Arising Change: | Reason: | |
| | Correction of labelling error on Employment Allocations | Correction of an error | |
| | Addition of Employment Safeguarding Area to the map | To Support Policy E4 - Safeguarded Employment Sites | |






© Crown copyright and database rights 2017 Ordnance Survey 100025371.

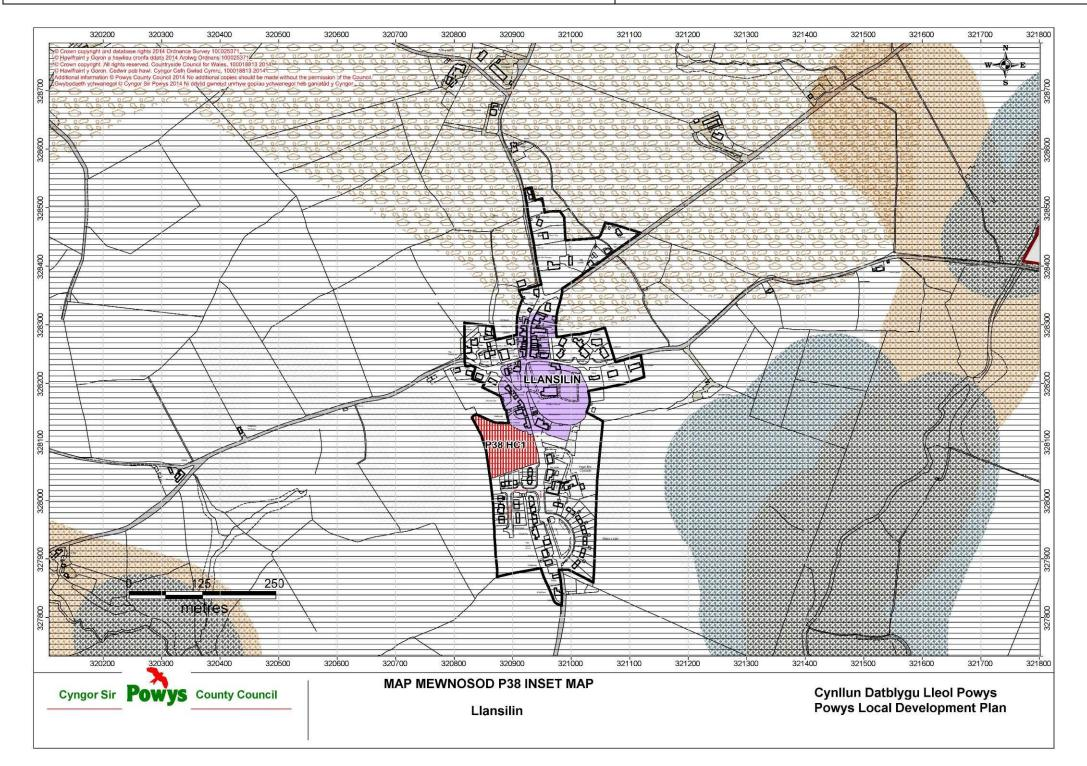
| Matters Arising Change (MAC) Ref: MAC M38 | Map Number / Name: | P36 / Llanrhaeadr ym Mochnant |
|---|--|-------------------------------|
| Matters Arising Change: | Reason: | |
| Addition of Welsh Language Strongholds to the Map | To Support Policy DM12 – Welsh Language Speaking Strongholds | |






 $\ensuremath{\mathbb{C}}$ Crown copyright and database rights 2017 Ordnance Survey 100025371.

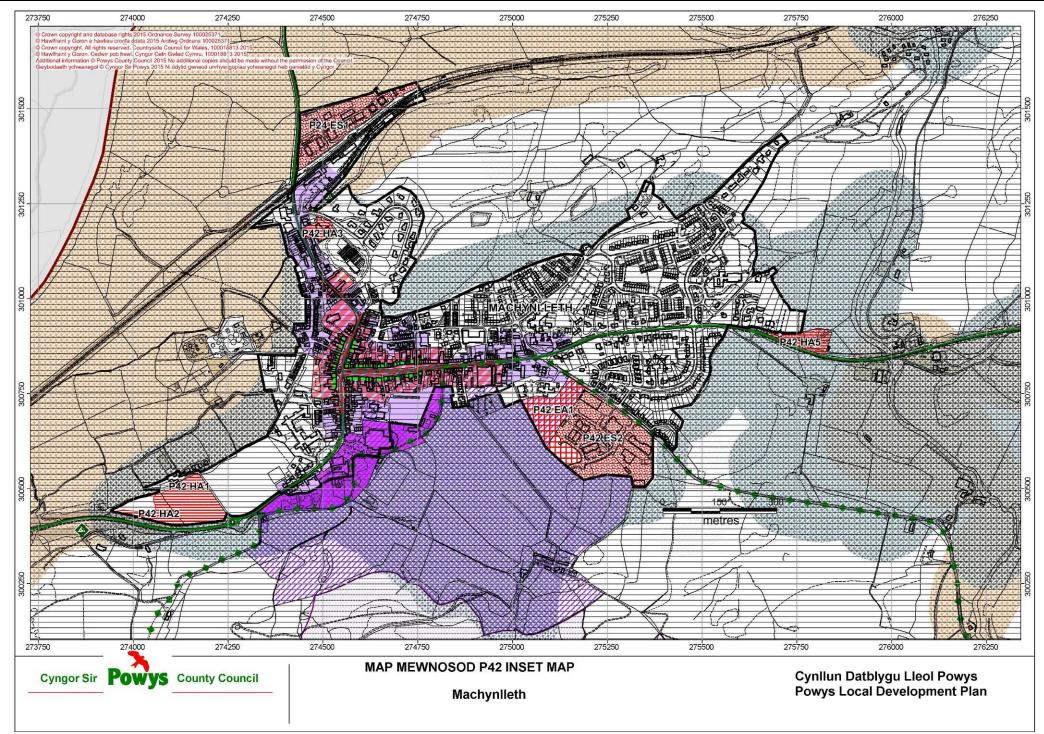
| Matters Arising Change (MAC) Ref: MAC M39 | Map Number / Name: | P38 / Llansilin |
|---|--------------------------|-------------------------------------|
| Matters Arising Change: | Reason: | |
| Addition of Welsh Language Strongholds to the Map | To Support Policy DM12 – | Welsh Language Speaking Strongholds |






© Crown copyright and database rights 2017 Ordnance Survey 100025371.

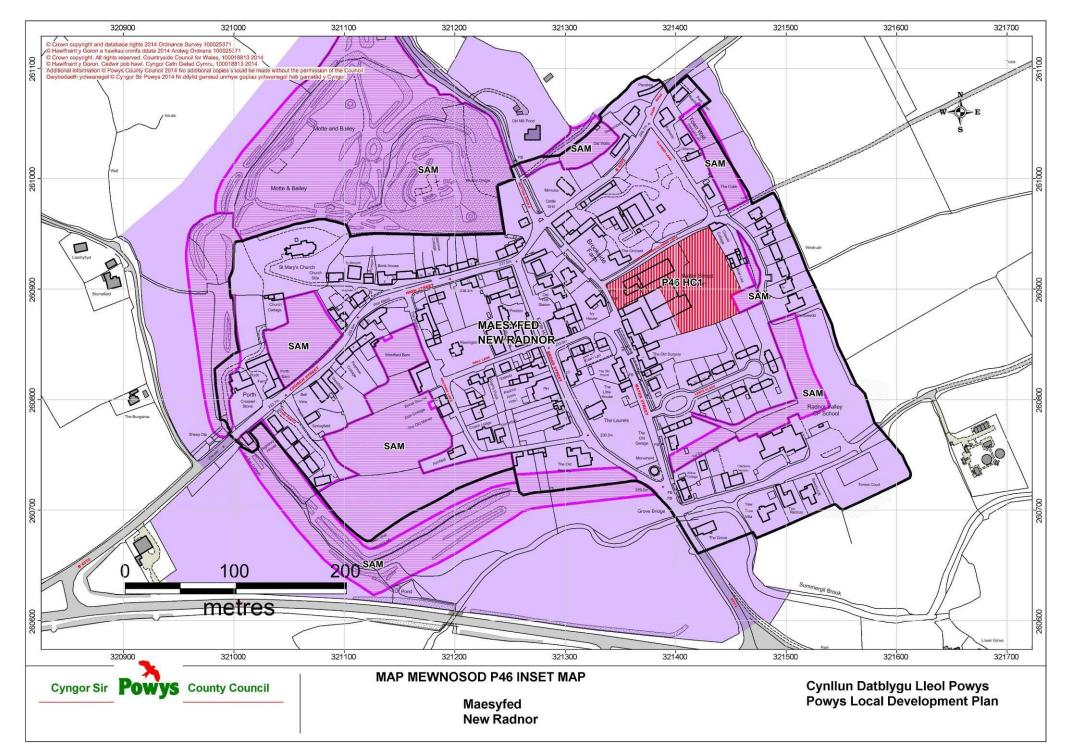
| Matters Arising Change (MAC) Ref: MAC M40 (PART) | Map Number / Name: | P42 / Machynlleth |
|--|---|-------------------------------------|
| Matters Arising Change: | Reason: | |
| Addition of Welsh Language Strongholds to the Map | To Support Policy DM12 – | Welsh Language Speaking Strongholds |
| Addition of Employment Safeguarding Areas to the map | To Support Policy E4 - Safeguarded Employment Sites To Support Revised Policy H11 – Gypsy and Traveller Site Provision | |
| Removal of Gypsy and Traveller Site P42 HA4 and Addition of Site P42 HA5 | | |






© Crown copyright and database rights 2017 Ordnance Survey 100025371.

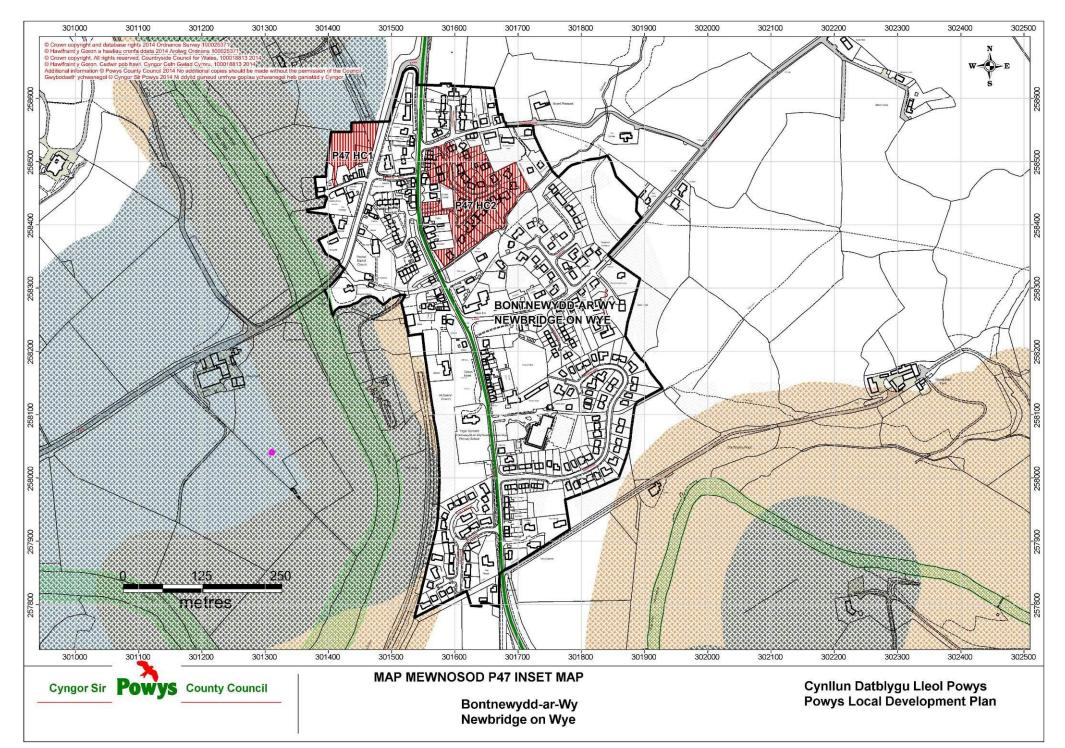
| Matters Arising Change (MAC) Ref: MAC M41 | Map Number / Name: | P46 / New Radnor |
|---|--|------------------|
| Matters Arising Change: | Reason: | |
| Removal of Solar Local Search Area | To Reflect Revised Policy RE1 – Renewable Energy | |






© Crown copyright and database rights 2017 Ordnance Survey 100025371.

| Matters Arising Change (MAC) Ref: MAC M42 | Map Number / Name: | P47 / Newbridge on Wye |
|---|---------------------------|------------------------|
| Matters Arising Change: | Reason: | |
| Addition of Housing Commitment P47 HC2 to the map | To Support Policy H2 – Ho | ousing Sites |





© Crown copyright and database rights 2017 Ordnance Survey 100025371.